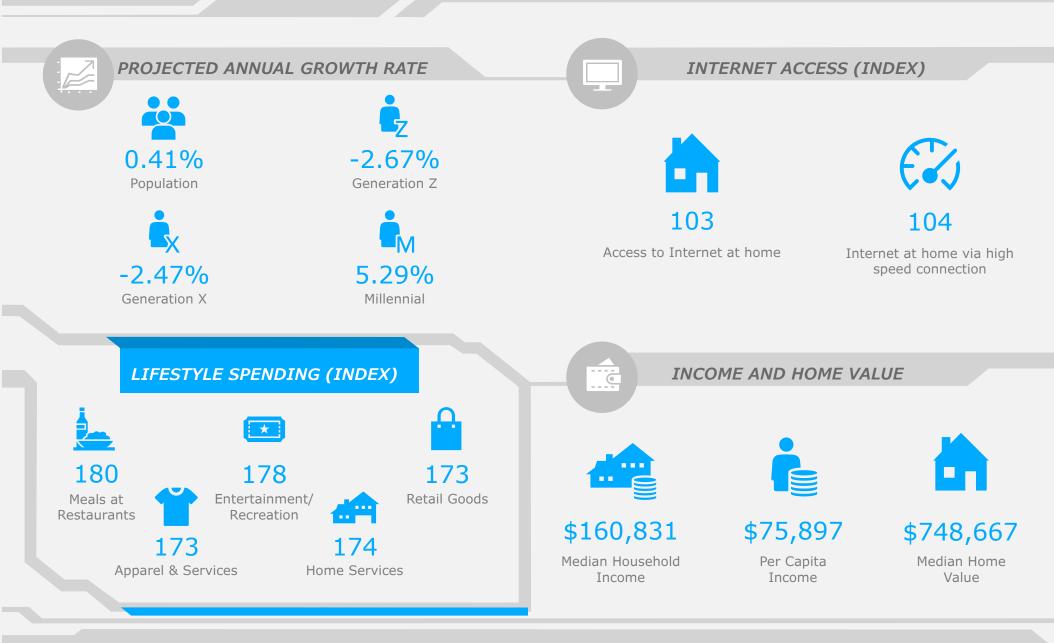
OFFICE MARKET PROFILE

3301 W 144th Ave, Broomfield, Colorado, 80023 Ring: 1 mile radius This infographic provides a set of key demographic, market potential and spending indicators that allow you to quickly understand the market opportunities and demographics of an area that provide powerful decision-making insight about office location.



Learn more about this data



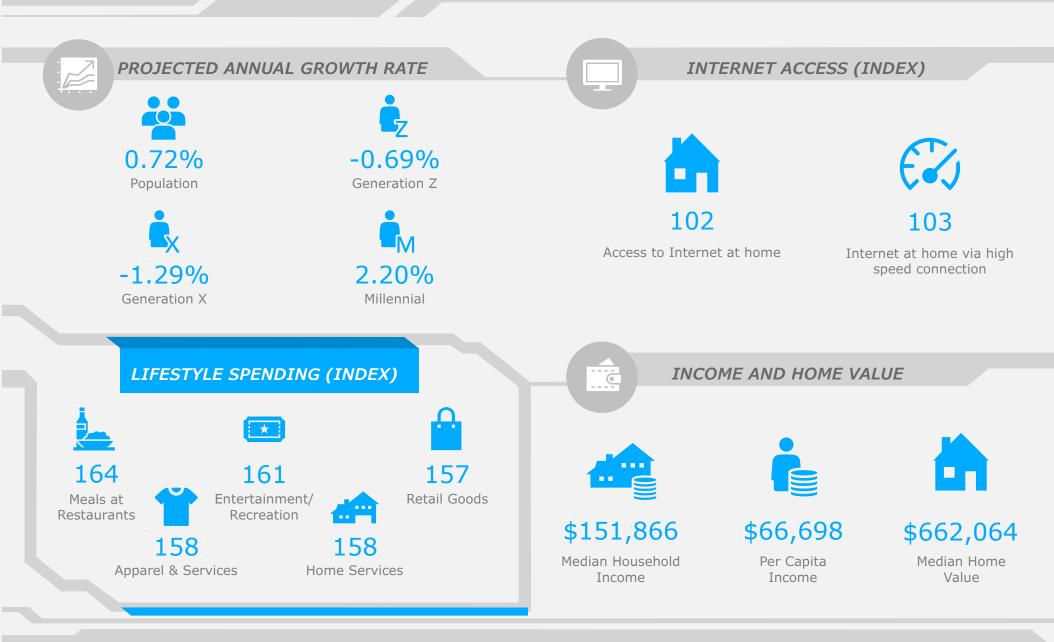
Source :This infographic contains data provided by Esri (2024, 2029), Esri-MRI-Simmons (2024), Esri-U.S. BLS (2024). © 2025 Esri

OFFICE MARKET PROFILE

3301 W 144th Ave, Broomfield, Colorado, 80023 Ring: 3 mile radius This infographic provides a set of key demographic, market potential and spending indicators that allow you to quickly understand the market opportunities and demographics of an area that provide powerful decision-making insight about office location.



Learn more about this data



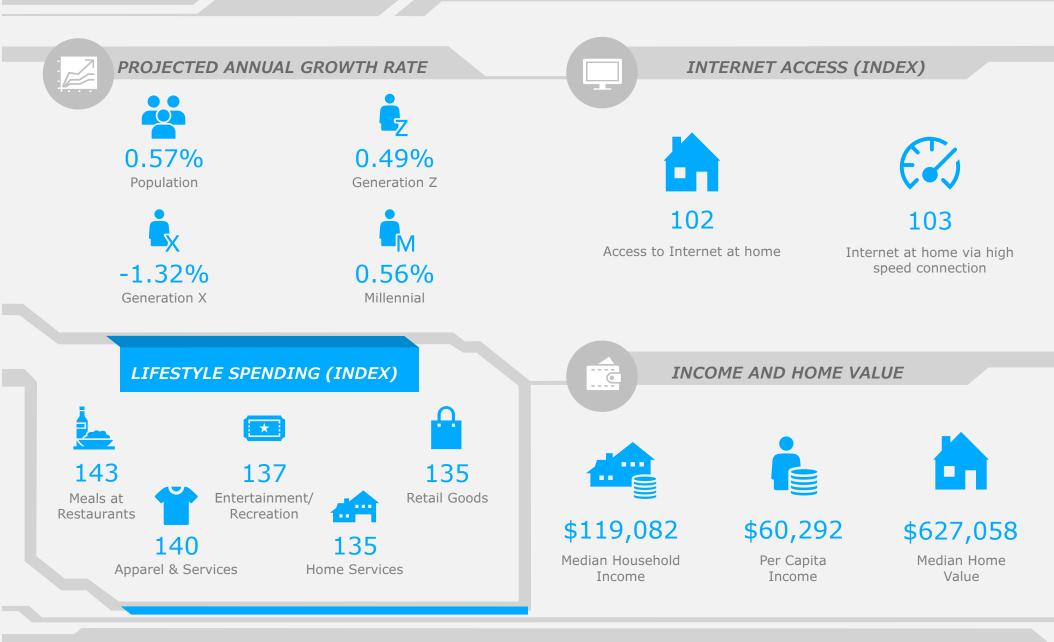
Source :This infographic contains data provided by Esri (2024, 2029), Esri-MRI-Simmons (2024), Esri-U.S. BLS (2024). © 2025 Esri

OFFICE MARKET PROFILE

3301 W 144th Ave, Broomfield, Colorado, 80023 Ring: 5 mile radius This infographic provides a set of key demographic, market potential and spending indicators that allow you to quickly understand the market opportunities and demographics of an area that provide powerful decision-making insight about office location.



Learn more about this data



Source :This infographic contains data provided by Esri (2024, 2029), Esri-MRI-Simmons (2024), Esri-U.S. BLS (2024). © 2025 Esri