


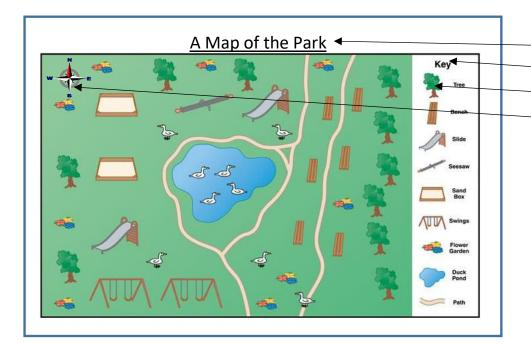
## **Knowledge Organiser- Around My School (Geography Year 1)**

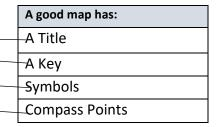
## **Compass Points**

Key Vocabulary	Definition		
Aerial View	A view from above		
Мар	A picture showing where things are located		
Location	The place where something is		
Compass	A tool used to find out directions		
Key	A tool used to find out what symbols on a map represent		
Navigate	To find the way.		



South







A person who draws maps is called a cartographer.



## **Knowledge Organiser- The UK (Geography Year One)**

## Map of the UK

Key Vocabulary	Definition		
Union	Joined together		
Kingdom	A country, or area ruled by a King or Queen		
Mountain	A landform (made of rocks and earth) that rises up		
	high. Mountains are higher and steeper than hills.		
Peak	The pointed top of a mountain.		
Coast	The area where land meets sea.		
Summit	The highest point of a hill or mountain.		
Valley	A low area of land between hills or mountains,		
	typically with a river or stream flowing through it.		
Gaelic	A Celtic language spoken in Scotland and Ireland.		
Seasons	Four different times of the year that have different		
	weather and temperatures (Spring, Summer, Autumn		
	and Winter).		



St George's Cross (England)	St Andrew's Cross (Scotland)	Union Flag of England and Scotland	St Patrick's Cross (Ireland)	Union Jack

